

Heritage Inventory Site Card

Site Card must be completed in conjunction with the *Guidelines for Conducting Historical Archaeological Surveys* at www.heritage.vic.gov.au.

1. Place					
Name Church Road s	site	300000			
Other/former names					
Current site description					
Opposite the junction of Church Road with the Western Highway, west of Trawalla, is a slightly elevated and bare patch of land. Artefacts are located on the surface and were found during test excavations in the vicinity. Iron features, perhaps part of a pulley system, are attached to wooden posts beside the highway. Aerial photographs from the 1960s show a structure which has since been demolished.					
2. Current statutory listing		3. Suggested protection			
Victorian Heritage Registe	r Number	Victorian Heritage Register			
Heritage Overlay Number		Heritage Overlay, Local Planning Scheme			
4. Archaeological description					
Surface cultural material Features Artefacts / Artefact scatter	Sub-surface cultura Disturbance	al deposits Archaeological potential			
5. Archaeological significant	ce				
High Me	edium Low	None Unknown			
6. Location					
Site location (where known) Western Highway, west of Trawalla					
Street number 4022 Street Western Highway					
Suburb Trawalla		State VIC Postcode 3373			
Local Government Area Pyrenees					
Full AMG co-ordinates (must be AGD 66) Easting 717398 Northing 5853793					
Mapsheet name and number (1:100,000 only) Beaufort South, 7523-2-S					
7. Cadastral location					
County	Parish Beaufort	Trawalla Township			
Section 5	Allotment 4A	_{SPI} 4A~5\PP2096			

8. Indigenous values Site has known Indigenous values Victorian Aboriginal Heritage Register Number 9. Associated sites (Inventory, VHR, HO or other)					
10. Keywords					
☐ early 19 th century	urban	☐ pastoral	domestic		
mid 19th century	outside urban	agricultural	industrial		
☐ late 19 th century		☐ timber	☐ commercial		
early 20 th century		mining	☐ religious		
mid 20 th century		☐ transport	maritime infrastructure		
mid-late 20th century		□ communication	civic		
		recreation	☐ military		
11. Plan of site noted (eg 1:100,000).	Please attach separate	plan. All features on the plan	n must be labelled and scale		

12. Place history (attach sheet if necessary)

The site lies in the centre of the Mount Emu Creek floodplain west of Trawalla, an area of gold mining activity during the first half of the 20th century. After the initial gold rushes of the 1850s, there followed further phases of mining activity in the 1880s; the period 1913-1918; and to a limited extent in the 1930s, during the depression (Nunan 1971, 11). Most mining activity in the region occurred north-east of Beaufort, though there were also operations close to Trawalla (Nunan 1971, 11). Four alluvial mines dating from the first half of the 20th century are depicted on a map of mines in the vicinity of Mount Emu Creek: Unity, Trawalla Leads, Amazon and Southern Hope (Cayley and McDonald 1995, 97, fig. 53, Appendix 2). These are all located to the south of the Church Road site, the closest being the Amazon mine, a reef mining site operational from 1938 where there are two mine shafts and associated equipment (Cayley and McDonald 1995, 95). The mine was not particularly successful, and remained operational thanks to government support (Nunan 1971, 12). It is likely that the Church Road site is contemporary with, and perhaps associated with, the early-20th-century mines.

 Interpretation of site (Include phases in the development of the site, functions and activities represented)

An aerial photograph taken in 1963 (906/6 Standard Mapsheet Photography, 7523S4, 906/6, no. 84) shows a standing structure, since demolished, at the location of the Church Road site, which is located in a small; irregular shaped subdivision of land. It is likely that the site was associated with the nearby mines, though whether it was a residence, public house or an industrial-related installation is unknown.

Test excavations in the vicinity of Church Road located glass and ceramic artefacts in seven test holes (fig. 3). Finds from the Church Road site include ceramic, bottle glass, fragments of iron and copper and cylinders of charcoal (figs. 8 and 9). The material appears to date from the first half of the 20th century, though the function of the site cannot be inferred from this small sample. The iron installation attached to wooden posts to the south of the site includes a length of piping on one side and a latch on the other (figs. 6 and 7). This feature has not been identified, though it is likely to be associated with the site's function, perhaps as a pulley. Therefore, it is possible that the site had a role in the processing of material obtained from the nearby gold mines.

14. Assessment of archaeological significance

The structure that once stood at the Church Road site has been demolished since the 1960s. During subsurface testing (undertaken as part of CHMP no. 11481), one test hole was found to contain loose earth with plentiful wood and some artefacts mixed in. On the basis of this excavation, the condition of the site appears to be poor. The excavated artefacts date from the first half of the 20th century, and include glass, ceramic and metal. The site is deemed to have low archaeological significance in terms of its condition, though as its function has not been identified, its overall significance is hard to assess.

15. Assessment of cultural heritage significance



Statement of Significance attached

Historical significance

The cultural heritage significance of the site is that it constitutes a structure in the Trawalla area dating from the early-mid 20th century and perhaps associated with mining in the region. However, the site's identification and function are not known.

Scientific significance

The unidentified iron installation on the wooden post to the south of the site might have technological significance. There is little scientific significance in an archaeological sense because the site appears to be in a poor condition.

Aesthetic significance

There is little aesthetic value to the site, other than its position on the Mount Emu Creek floodplain at Trawalla, which does have aesthetic value (fig. 4).

Social or spiritual significance

The social significance of the site is its relation with occupation of the Trawalla region in the early 20th century, and its possible association with the mining operations that occurred there.

16. Present use

The land is currently overgrown pasture, though does not appear to be currently used for livestock grazing.

17. Threats

The proposed construction of the Western Highway will destroy the site, as both lanes of the new highway will pass through the site.

18 References/ Informants

Anderson, H. 1969: The Flowers of the Field: A History of Ripon Shire. Hill of Content, Melbourne

Anderson, W., Kiddell, H. and Watson, B. 2011: Western Highway Project. Burrumbeet to Beaufort duplication. CHMP 11481. Dr Vincent Clark & Associates, Coburg.

Cayley, R.A. and McDonald, P.A. 1995: Beaufort 1:100 000 Map Geological Report. Geological Survey Report 104.

Nunan, J. 1971: Squatters and Soldiers: Trawalla 1839-1971. Back to Trawalla Committee, Ballarat.

19. Photographs of site

Please attach as separate sheet.

20. Map showing location of site

Please attach separate plan.

Map must clearly identify assessed area and include any street addresses (eg excerpt from Melway and its reference numbers.)

Describe in detail directions to locate the site in the future

From Beaufort town centre, follow the Western Highway in an easterly direction for 7 km. The site is located to the north of the highway, directly opposite the Church Road junction.

21. Owner & Occupier Details

Agency	
Owner's name K.J. and A. Topp	
Contact name	
Postal address 151 Beaufort-Lexton Road,	Beaufort, Victoria 3373
Telephone	Facsimile
Email address	
Occupier's name	
Postal address	
Telephone	Facsimile
Email address	
Recording Archaeologist Will Anderson	
Company name Dr Vincent Clark & Associates	Date recorded 8/4/2011 (Day/Month/Year)
Other Comments:	

Return completed Site Cards to Heritage Victoria via email at archaeology.admin@dpcd.vic.gov.au or Heritage Victoria, PO Box 2392, Melbourne 3001

Office Use Only	
Report Numbers	Associated Consent numbers

Any personal information about you or a third party in your correspondence will be collected, held, managed, used, disclosed or transferred in accordance with the provisions of the Information Privacy Act 2000 (Vic) and applicable laws. Enquiries about access to information about you held by the Department should be directed to the Privacy Officer, Department of Planning and Community Development, PO Box 2392, Melbourne, VIC 3001.

Notwithstanding the above, please note that information provided to enable the administration of the Heritage Act 1995 may be disclosed to persons with an interest in the heritage place or object particularly, and information provided as part of a permit application may be made available on-line where the application has been publicly advertised under section 68 of the Heritage Act 1995.

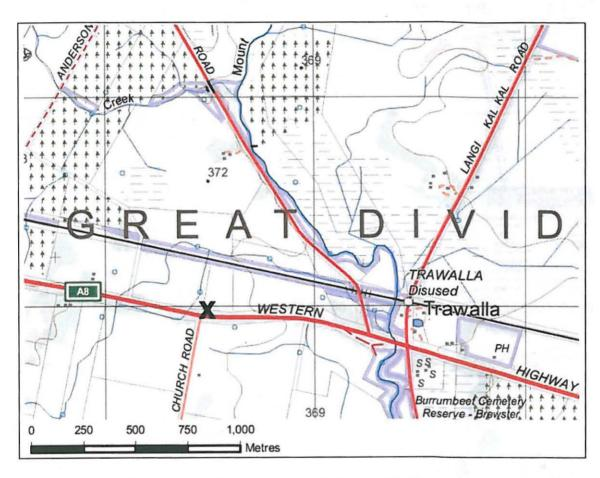


Fig. 1: Location of Church Road site (marked with 'x') on Victorian topographic map (1:30,000), sheet number 7523-2-2-1 (2010)

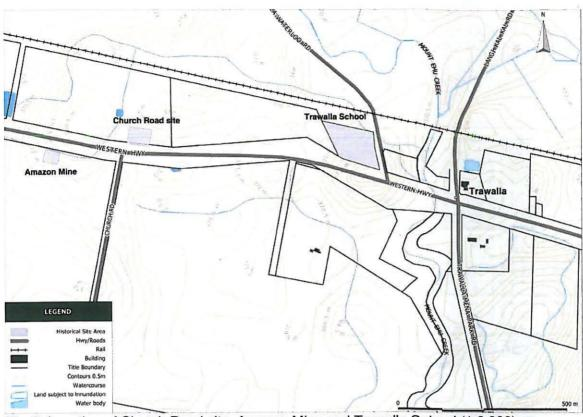


Fig. 2: Location of Church Road site, Amazon Mine and Trawalla School (1:6,000)

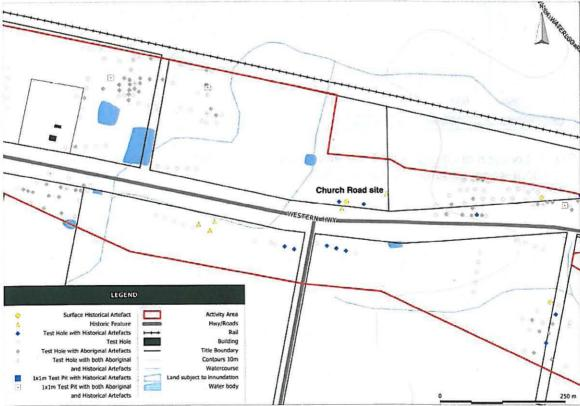


Fig. 3: Subsurface testing in the Trawalla area, showing concentrations of historic artefacts near the Church Road site (1:6,000)



Fig. 4: View of Church Road site, facing west (W. Anderson, 8/4/2011)



Fig. 5: Spoil from TH402, containing wood and detritus (W. Anderson, 8/4/2011)



Fig. 6: Feature on wooden posts at Church Road site (W. Anderson, 8/4/2011)



Fig. 7: Detail of feature (latch?) on wooden post at Church Road site (W. Anderson, 8/4/2011)



Fig. 8: Finds from Test Hole 402, Church Road site



Fig. 9: Finds from Test Hole 402, Church Road site

