

Heritage Inventory No: H 7 5 2 3 - 0 5 8 2	Heritage Inventory No:	H	7	13	2	3	_	C	Ó	8	2.
--	------------------------	---	---	----	---	---	---	---	---	---	----

# **Heritage Inventory Site Card**

Site Card must be completed in conjunction with the *Guidelines for Conducting Historical Archaeological Surveys* at www.heritage.vic.gov.au.

1. Place	
Name Trawalla School	Cine
Other/former names	
Current site description	
The grounds of the former school at Trawalla are situated Western Highway and Waterloo Road, west of Mount Englished by overgrown pine and fir trees; towards the schoalt blocks; in the northeast is a concrete platform - the brick and some glass and ceramic fragments are spread photographs from the 1960s show a structure, since derived	mu Creek, Trawalla. The plot is outhwest is a circular feature of a footings of a structure; piles of a across the area. Aerial
2. Current statutory listing	3. Suggested protection
Victorian Heritage Register Number	Victorian Heritage Register
Heritage Overlay Number	Heritage Overlay, Local Planning Scheme
4. Archaeological description	
Surface cultural material  Features  Artefacts / Artefact scatter  Sub-surface cultural deposit Disturbance	Archaeological potential
5. Archaeological significance	. = 100 CGT , 1901 Calpelo
High Medium Low	None Unknown
6. Location	
Site location (where known) Waterloo Road, Trawalla	
Street number Street Western Highway	
Suburb Trawalla State	vic Postcode 3373
Full AMG co-ordinates (must be AGD 66) Easting 718031	Northing 5853790
Mapsheet name and number (1:100,000 only)  Beaufort South, 7523-7	2-S
7. Cadastral location	
County Parish Trawalla To	ownship Trawalla
Section Allotment 1 SI	<sub>PL</sub> 1\TP545466

Site has known Indig	genous values	Victorian Aboriginal Heritage Reg	ister Number 7523-0260
9. Associated sites (Inv	entory, VHR, HO or	other)	
does not continue in	to the area of the	7523-0260 Trawalla 5A. The historic site, it is possible the proximity to Mount Emu C	nat there is a continuation
10. Keywords			aros slove.
☐ early 19 <sup>th</sup> century	urban	☐ pastoral	☐ domestic
mid 19th century	outside urban	agricultural	☐ industrial
■ late 19 <sup>th</sup> century		☐ timber	☐ commercial
early 20 <sup>th</sup> century		☐ mining	religious
mid 20th century		☐ transport	maritime infrastructure
☐ mid-late 20 <sup>th</sup> century		☐ communication	civic
		recreation	☐ military
11. Plan of site noted (eg 1:100,000).	Please attach sepa	rate plan. All features on the pla	n must be labelled and scale

## 12. Place history (attach sheet if necessary)

Aboriginal occupation of the Trawalla area (the name is thought to mean 'wild water' or 'much rain') spans centuries and millennia, as recent investigations in the area have shown (Anderson et al. 2011). The first European settlers in Trawalla set up sheep and cattle grazing runs, and Trawalla station was established in 1838/9 (Anderson 1969). The early years of European settlement are recorded in Katherine Kirkland's memoir, 'Life in the Bush', published in 1845 (Anderson 1969). Following the discovery of gold in the Beaufort and Waterloo areas from the 1850s, Trawalla would have experienced growth, and it might have been the location of one of the coaching stations run by Cobb & Co. which operated a line along what is now the Western Highway. In the 1870s, the Ballarat to Ararat railway opened, and Trawalla station was located on this line, between Burrumbeet and Beaufort.

The site is likely to be the site of the first school at Trawalla. Trawalla is famed as the birthplace of James Henry Scullin, Australian prime minister between 1929-1932. It is possible that Scullin attended the school located at the present site. According to a local history of the Trawalla area (Nunan 1971), the first records of a headmaster at Trawalla school date from 1885. Whether this was located at the present site is uncertain. The school was closed in the late 1960s and a new primary school was later built on the opposite side of Mount Emu Creek.

represented)	it of the site, functions and activities
There can be little certainty about the site's chrono occurring there on the limited recorded evidence. If the area might be part of the main school building, taken in 1963 (906/6 Standard Mapsheet Photogramearby include ceramic and glass sherds that appears the concrete footings in the northeast of the area phalf of the 20th century. The site's function as a school between 1885 and 1971.	The basalt feature in the southwest of which shows up on aerial photographs aphy, 7523S4, 906/6, no. 84). Artefacts ear to date from the early 20th century. Corobably date from the mid- or second
14. Assessment of archaeological significance	y wy fareni o kolas a
There is a high likelihood of in situ structural remain assessed to have moderate archaeological significant	
15. Assessment of cultural heritage significance	Statement of Significance attached
Historical significance	
	N.

Colombia de la colombia del colombia del colombia de la colombia del colombia del colombia de la colombia del colombi						
Scientific significance						
•						
						* .
					2	
			100			*
Aesthetic significance						
	9					
Social or spiritual significance						
					9	
	-					

#### 16. Present use

The block is currently vacant.

#### 17. Threats

There are no known immediate threats to the site. Proposed construction of the Western Highway will not affect the present site.

### 18 References/Informants

Anderson, H. 1969: The Flowers of the Field: A History of Ripon Shire, Hill of Content, Melbourne.

Anderson, W., Kiddell, H. and Watson, B. 2011: Western Highway Project. Burrumbeet to Beaufort duplication. CHMP 11481. Dr Vincent Clark & Associates, Coburg.

Nunan, J. 1971: Squatters and Soldiers: Trawalla 1839-1971. Back to Trawalla Committee, Ballarat.

Mr John McCartney and Mrs Ann McCartney (pers. comm.)

## 19. Photographs of site

Please attach as separate sheet.

## 20. Map showing location of site

Please attach separate plan.

Map must clearly identify assessed area and include any street addresses (eg excerpt from Melway and its reference numbers.)

# Describe in detail directions to locate the site in the future

From Beaufort town centre, follow the Western Highway in an easterly direction for 7.5 km. At Trawalla, before reaching Mount Emu Creek, turn to the north along Waterloo Road. The site is on the corner of the Western Highway and Waterloo Road.

## 21. Owner & Occupier Details

Agency	
Owner's name Ann McCartney	
Contact name	
Postal address	
Telephone 53492526	
Email address	
Occupier's name	
Postal address	
Telephone	Facsimile
Email address	32
Recording Archaeologist Will Anderson	
Company name .Dr. Vincent Clark & Associates	Date recorded 27/7/2011 (Day/Month/Year)
Other Comments:	

other comments

Return completed Site Cards to Heritage Victoria via email at archaeology.admin@dpcd.vic.gov.au or Heritage Victoria, PO Box 2392, Melbourne 3001

Office Use Only	
Report Numbers	Associated Consent numbers

Any personal information about you or a third party in your correspondence will be collected, held, managed, used, disclosed or transferred in accordance with the provisions of the Information Privacy Act 2000 (Vic) and applicable laws. Enquiries about access to information about you held by the Department should be directed to the Privacy Officer, Department of Planning and Community Development, PO Box 2392, Melbourne, VIC 3001.

Notwithstanding the above, please note that information provided to enable the administration of the Heritage Act 1995 may be disclosed to persons with an interest in the heritage place or object particularly, and information provided as part of a permit application may be made available on-line where the application has been publicly advertised under section 68 of the Heritage Act 1995.

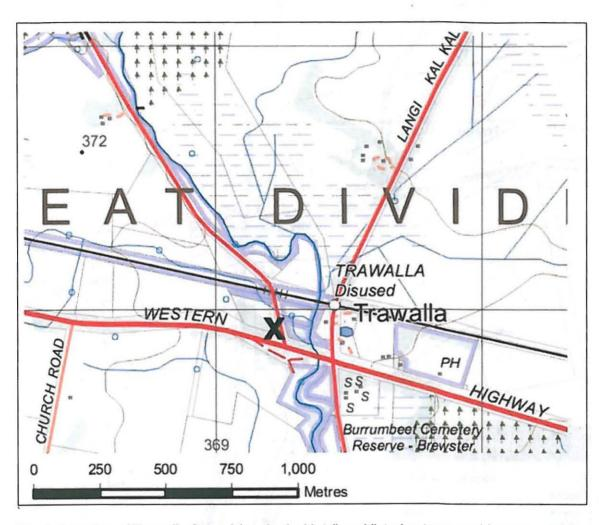


Fig. 1: Location of Trawalla School (marked with 'x') on Victorian topographic map (1:30,000), sheet number 7523-2-2-1 (2010)

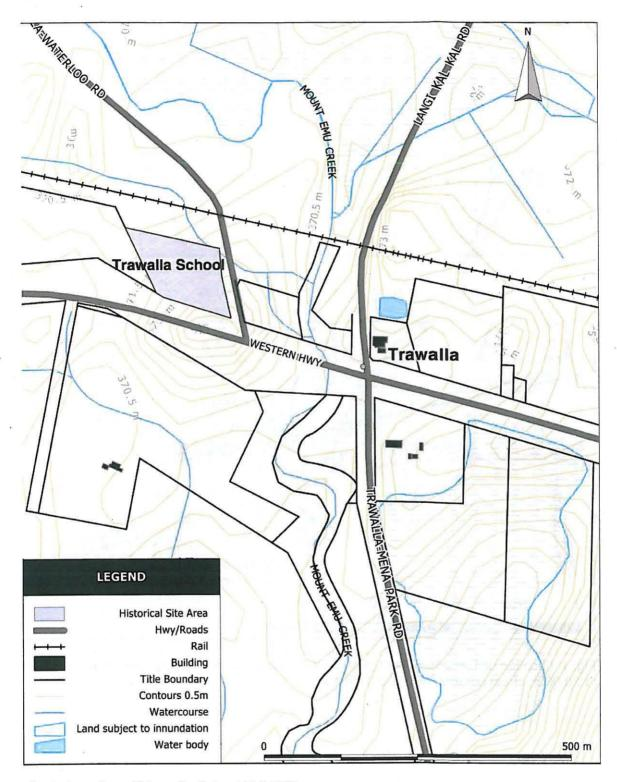


Fig. 2: Location of Trawalla School (1:6,000)

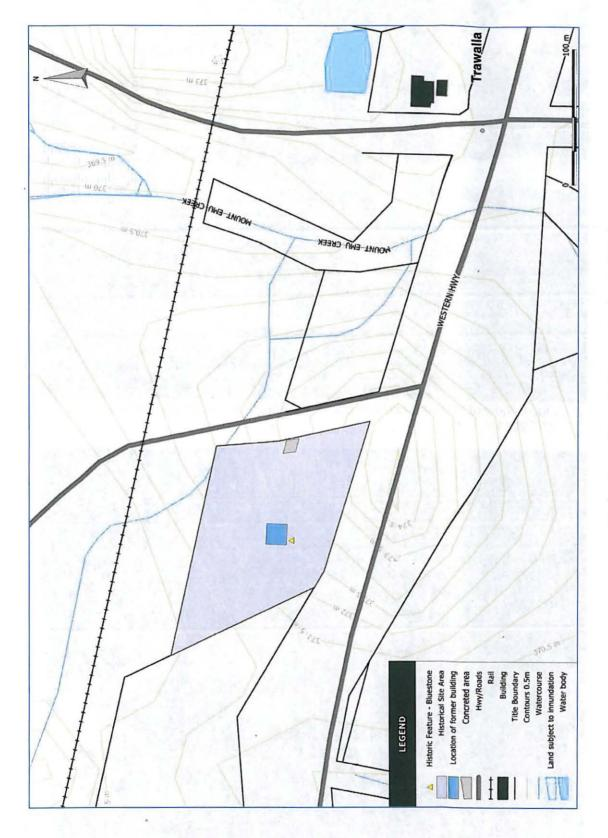


Fig. 3: Plan of Trawalla School (scale = 1:2,000)



Fig. 4: View of the southeastern part of the site, facing north (W. Anderson, 27/7/2011)




Fig. 5: Basalt feature in the southeast of the site (W. Anderson, 27/7/2011)





Fig. 7: Basalt feature in the southeast of the site (W. Anderson, 27/7/2011)





Heritage Inventory No:	7523-00	83
------------------------	---------	----

# **Heritage Inventory Site Card**

Site Card must be completed in conjunction with the *Guidelines for Conducting Historical Archaeological Surveys* at www.heritage.vic.gov.au.

1. Place		
Name Church Road s	site	30.00
Other/former names		
Current site description		
slightly elevated and bare found during test excava-	e patch of land. Artefact tions in the vicinity. Iron posts beside the highwa	Vestern Highway, west of Trawalla, is a sare located on the surface and were features, perhaps part of a pulley system, by. Aerial photographs from the 1960s and the surface
2. Current statutory listing	*	3. Suggested protection
Victorian Heritage Registe	er Number	Victorian Heritage Register
Heritage Overlay Number		Heritage Overlay, Local Planning Scheme
4. Archaeological descriptio	n	
Surface cultural material Features Artefacts / Artefact scatter	Sub-surface cultura  Disturbance	al deposits Archaeological potential
5. Archaeological significan	ce	
High Me	edium Low	None Unknown
6. Location		
Site location (where known)	Western Highway, y	
Street number 4022	Street Western Hig	
		State VIC Postcode 3373
Local Government Area Pyr		7000 5050700
Full AMG co-ordinates (must		7398 Northing 5853793
Mapsheet name and number (	1:100,000 only) Beaufort So	uth, 7523-2-S
7. Cadastral location		
County	Parish Beaufort	Trawalla Township
Section		<sub>SPI</sub> 4A~5\PP2096